# THE LONDON RESORT

### **The London Resort Development Consent Order**

BC080001

Environmental Statement Volume 3: Figures

Figure 12.56 Tree Constraints Plan

Document reference: 6.3.12.56 Revision: 00

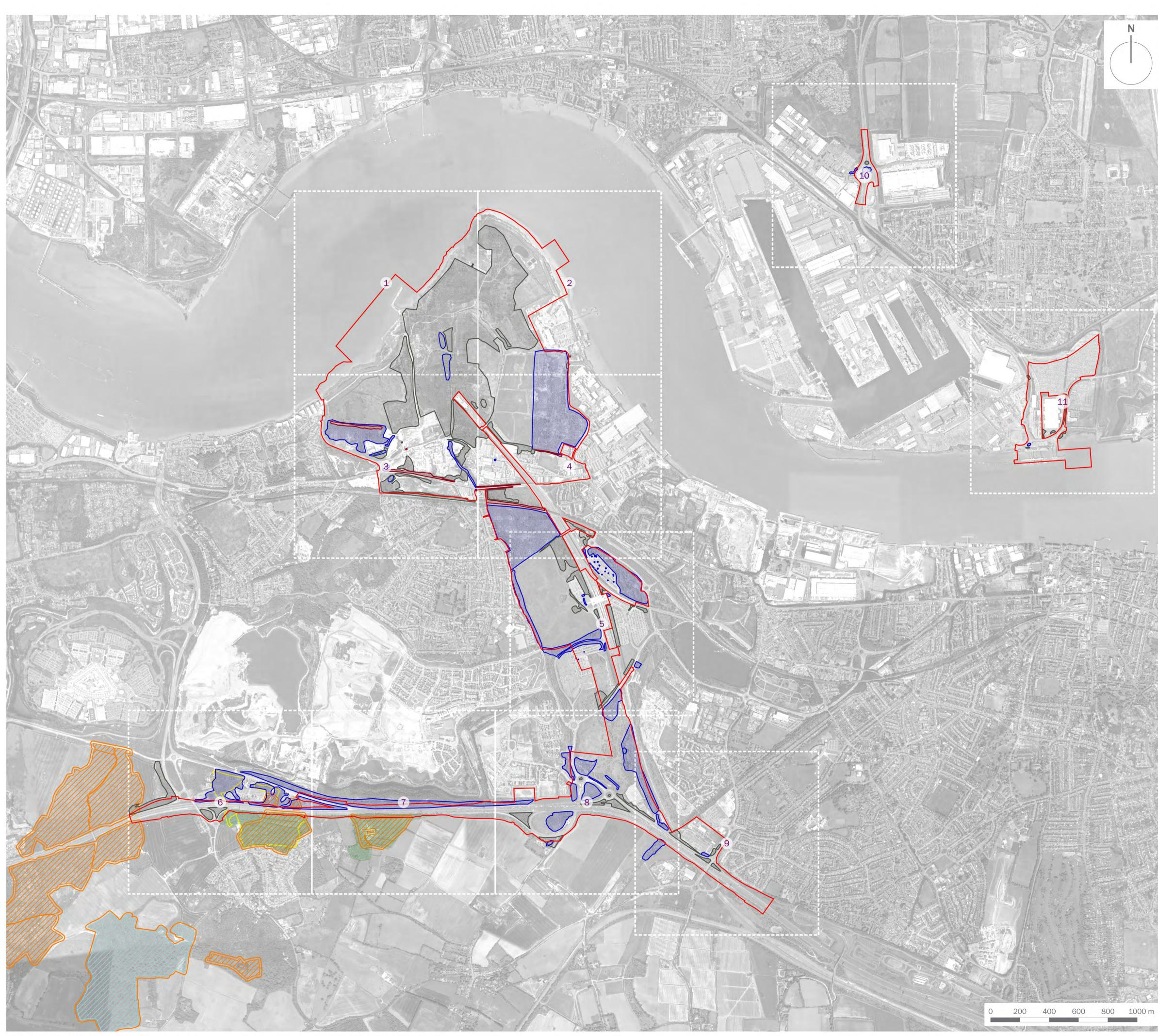
December 2020


Planning Act 2008 The Infrastructure Planning (Applications: Prescribed Forms and Procedure) Regulations 2009 Regulation 5(2)(a) The Infrastructure Planning (Environmental Impact Assessment) Regulations 2017 Regulation 12(1)



[This page is intentionally left blank]







To conform to BS 5837:2012 and planning validation requirements, this plan should be reconciled with topographical survey data once it is available.

### client

# London Resort Company Holdings Limited

project title

## **The London Resort**

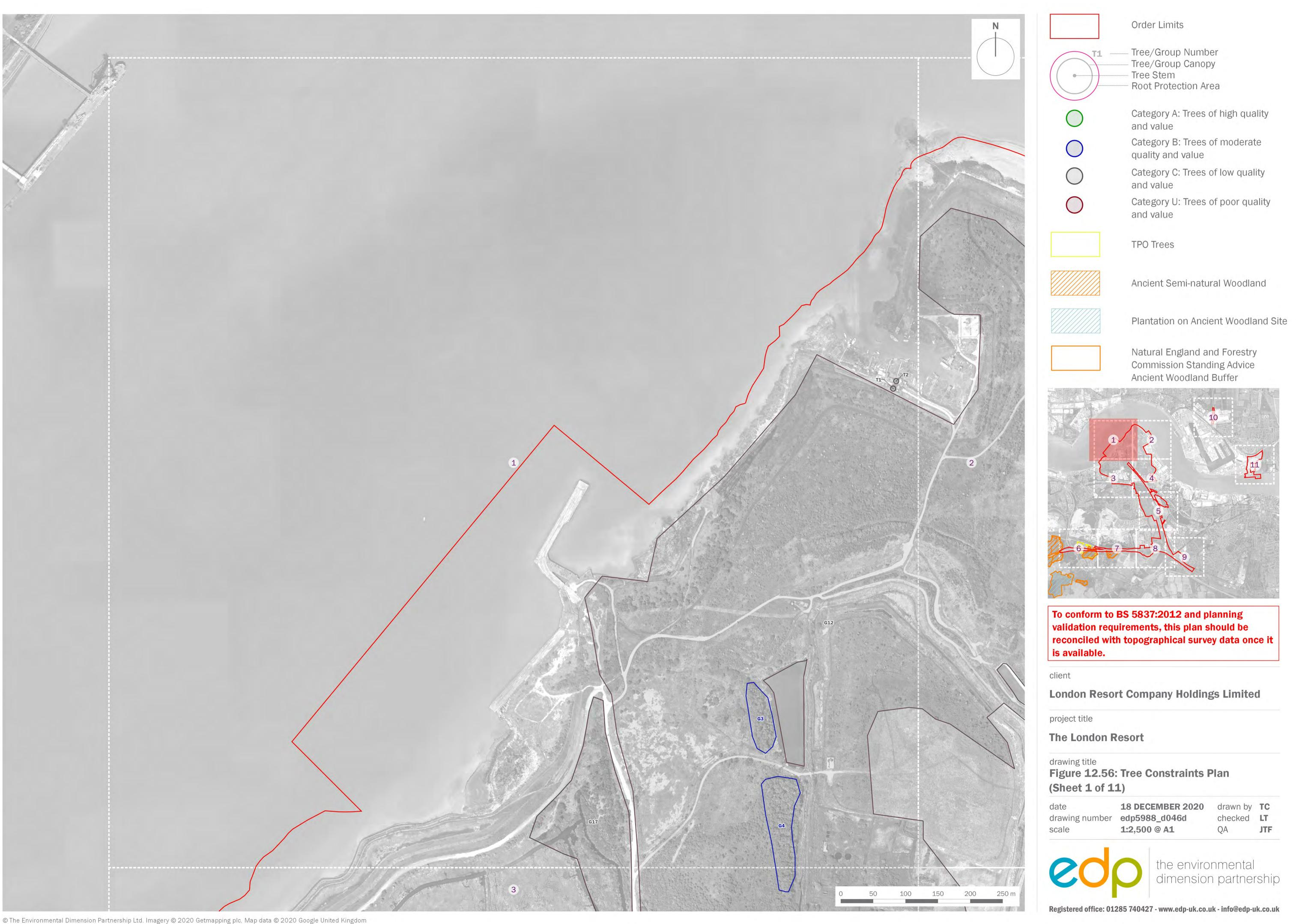
drawing title

# Figure 12.56: Tree Constraints Plan Overview

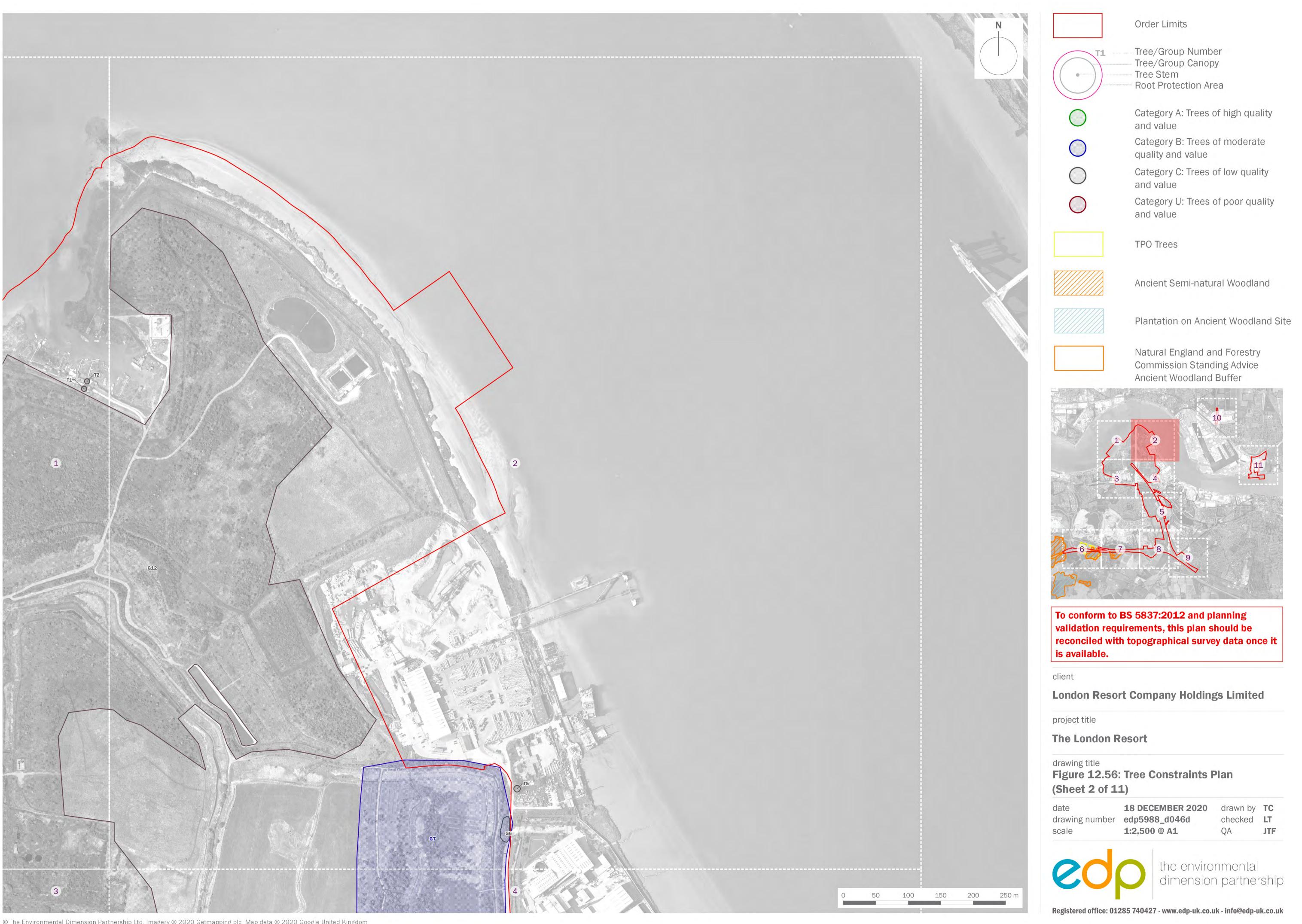
date	<b>18 DECEMBER 2020</b>	drawn by	тс
drawing number	edp5988_d046d	checked	LT
scale	1:12,500 @ A1	QA	JTF

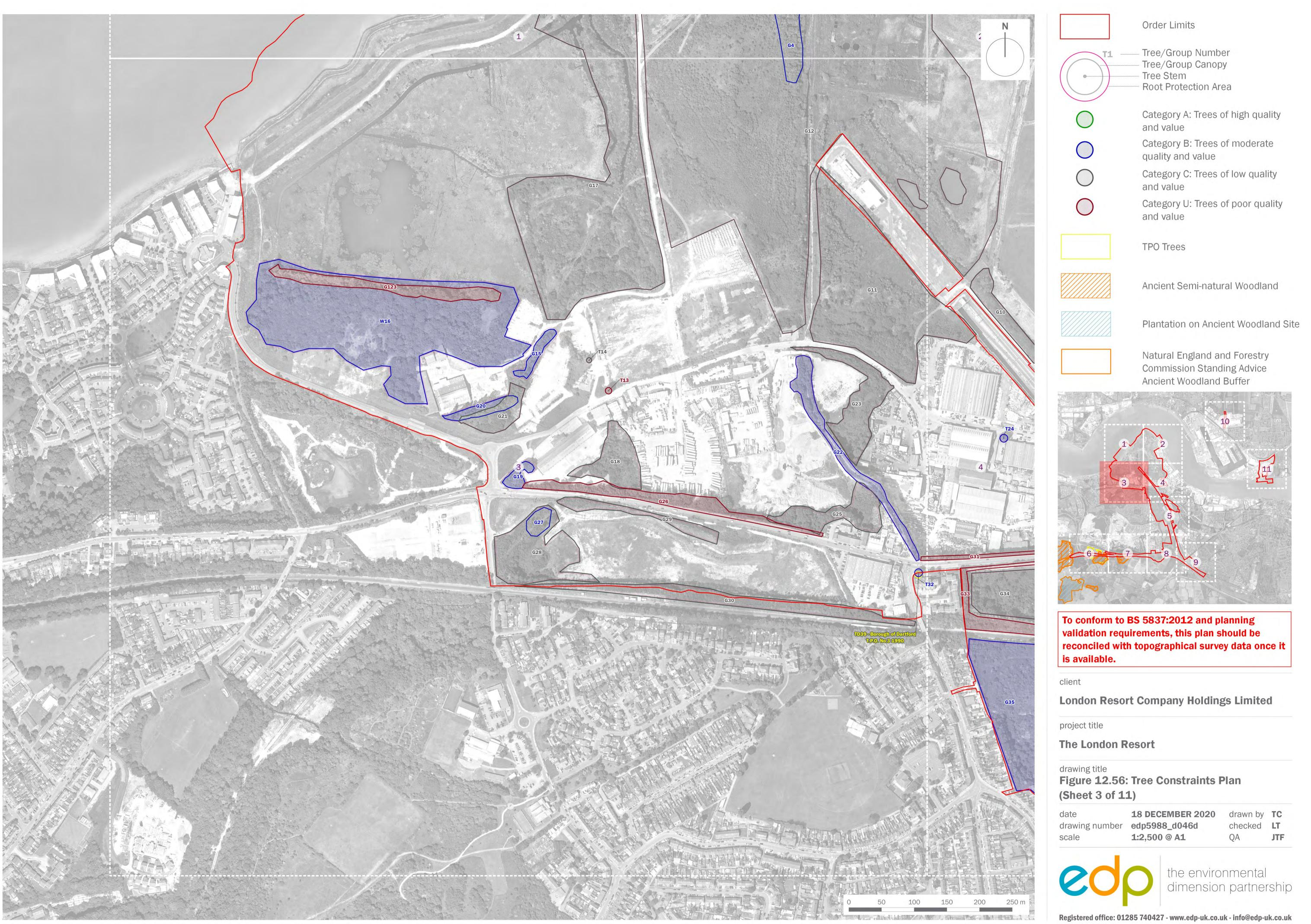
edp

the environmental dimension partnership

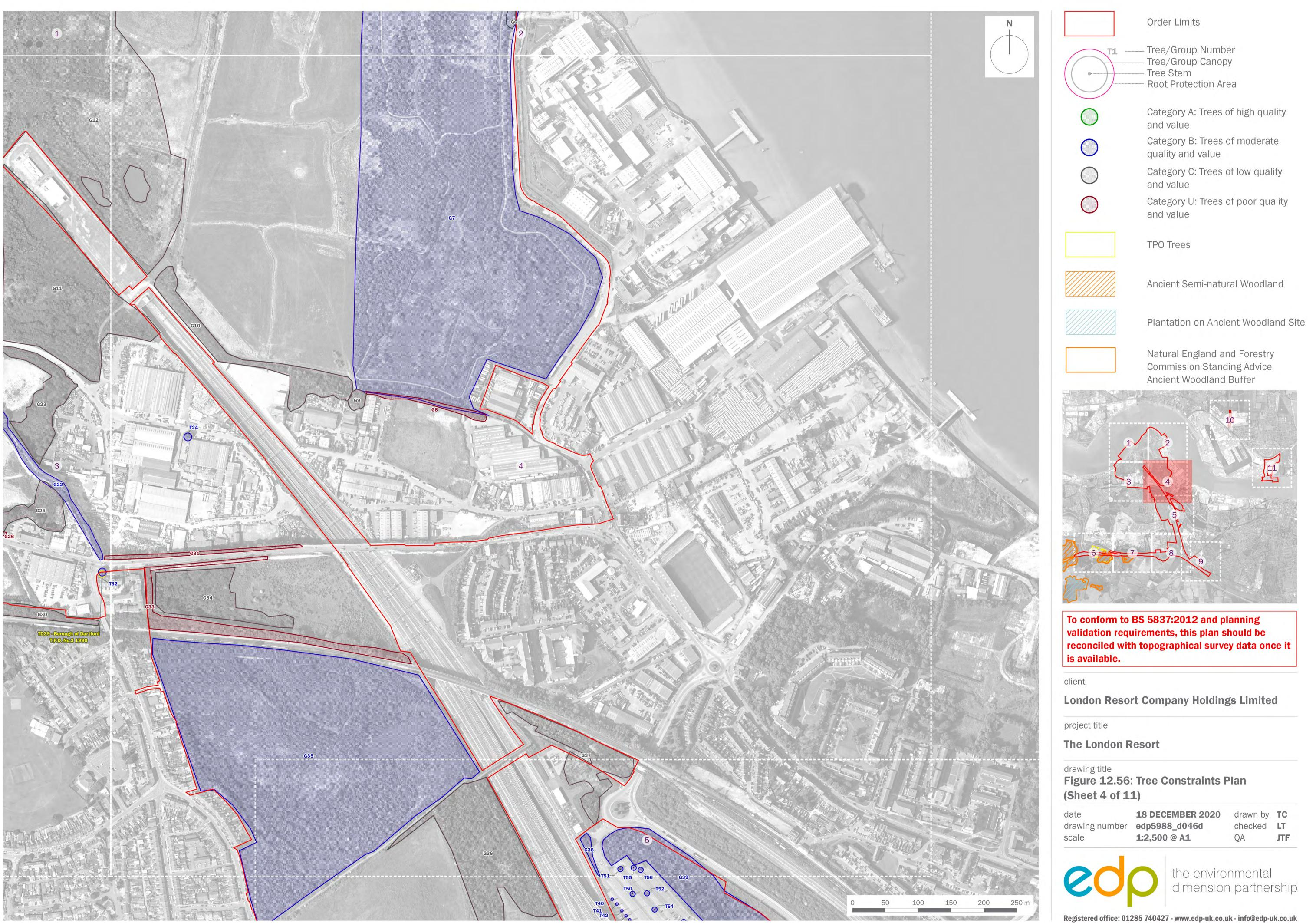


date	<b>18 DECEMBER 2020</b>	drawn by	тс
drawing number	edp5988_d046d	checked	LT
scale	<b>1:2,500 @ A1</b>	QA	JTF

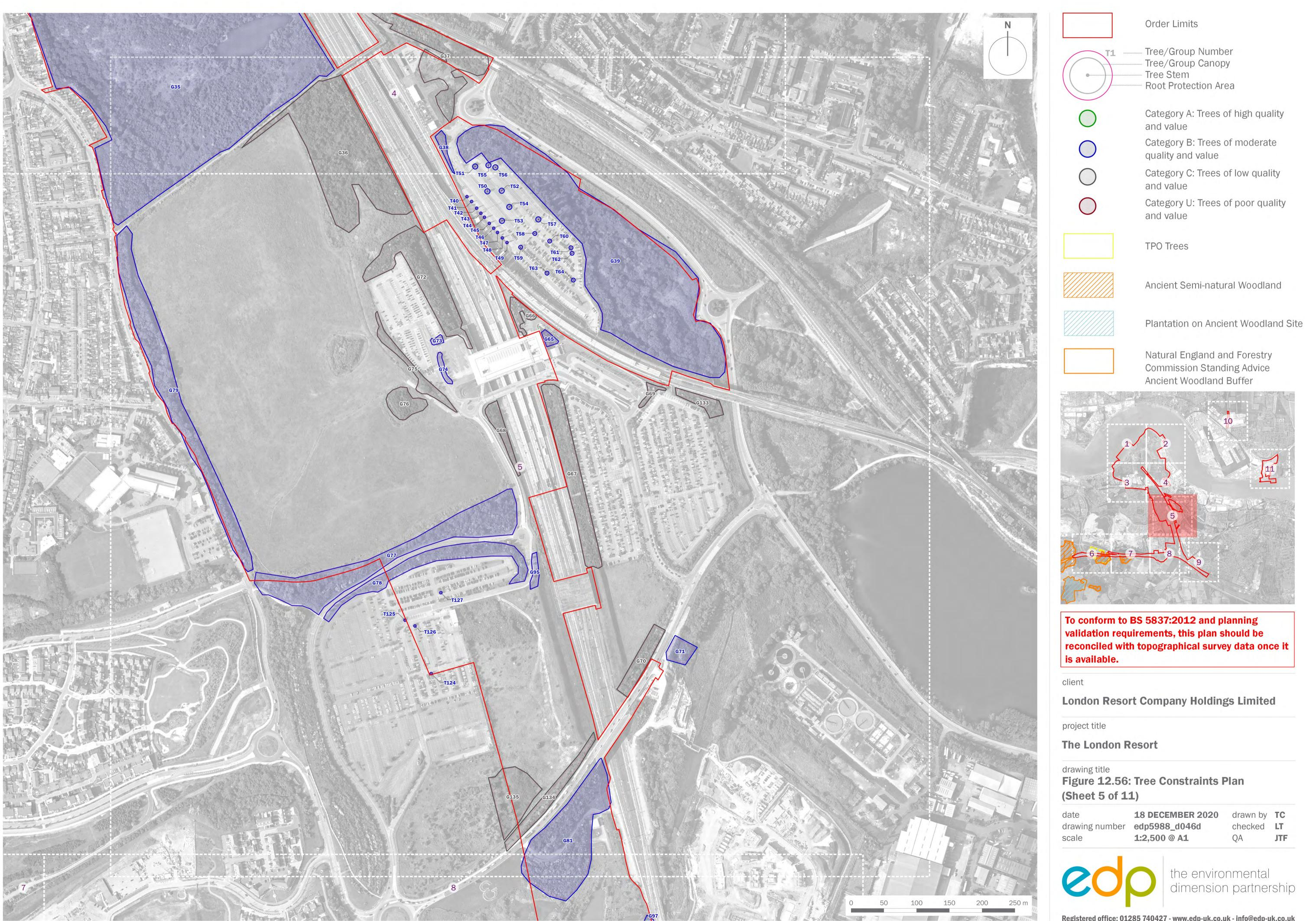




© The Environmental Dimension Partnership Ltd. Imagery © 2020 Getmapping plc, Map data © 2020 Google United Kingdom

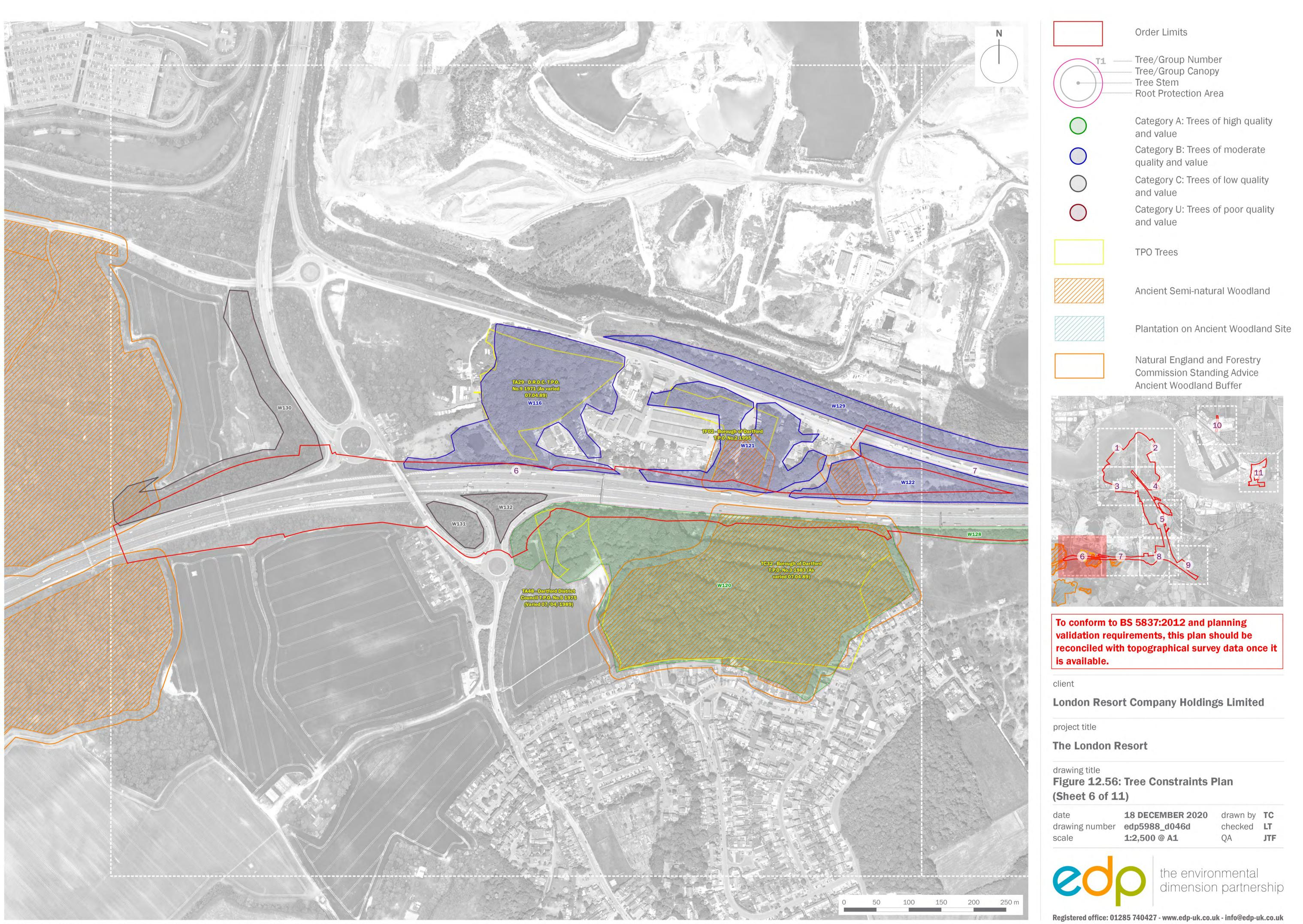


© The Environmental Dimension Partnership Ltd. Imagery © 2020 Getmapping plc, Map data © 2020 Google United Kingdom

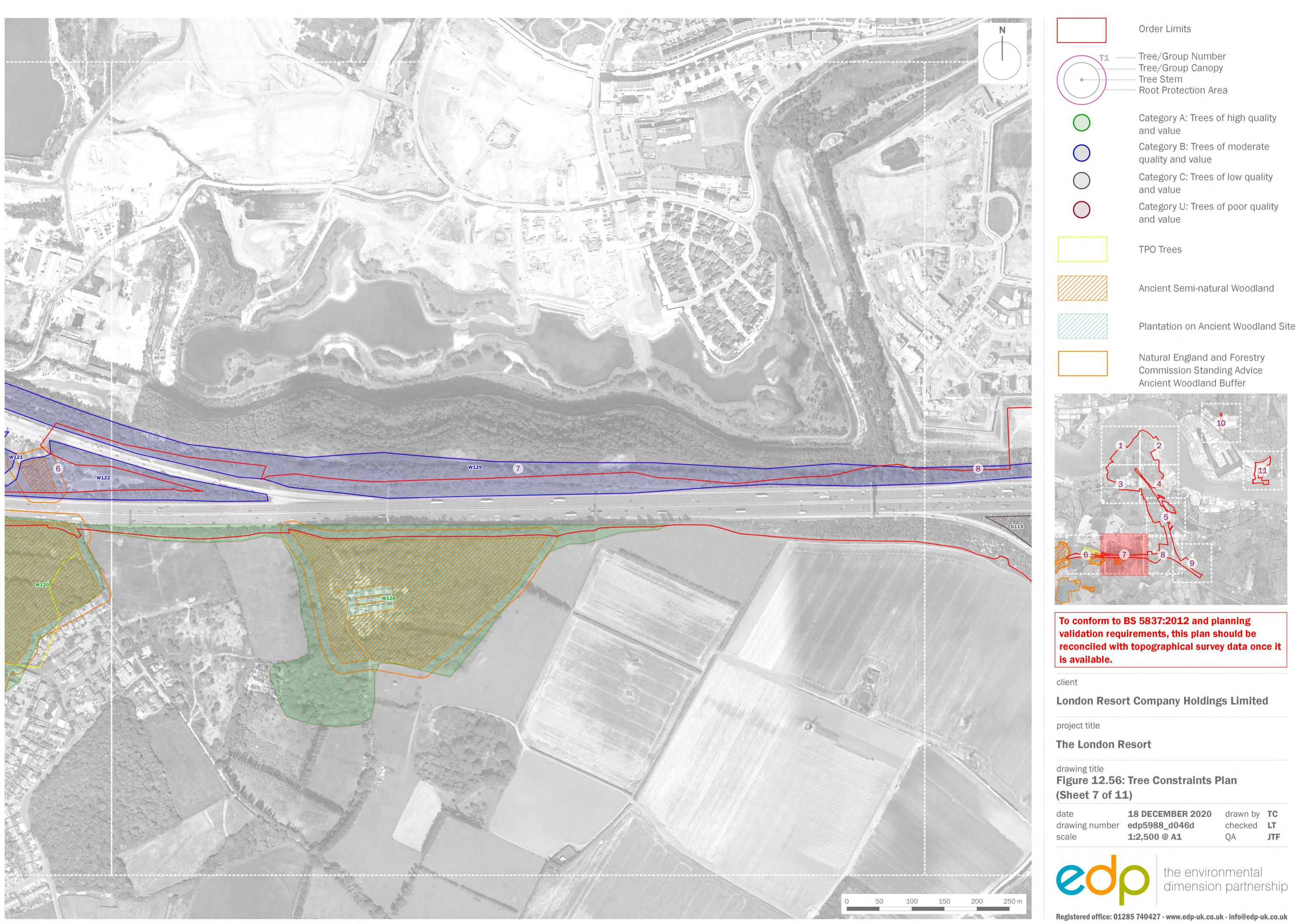


© The Environmental Dimension Partnership Ltd. Imagery © 2020 Getmapping plc, Map data © 2020 Google United Kingdom

date	<b>18 DECEMBER 2020</b>	drawn by	тс	
drawing number	edp5988_d046d	checked	LT	
scale	<b>1:2,500 @ A1</b>	QA	JTF	

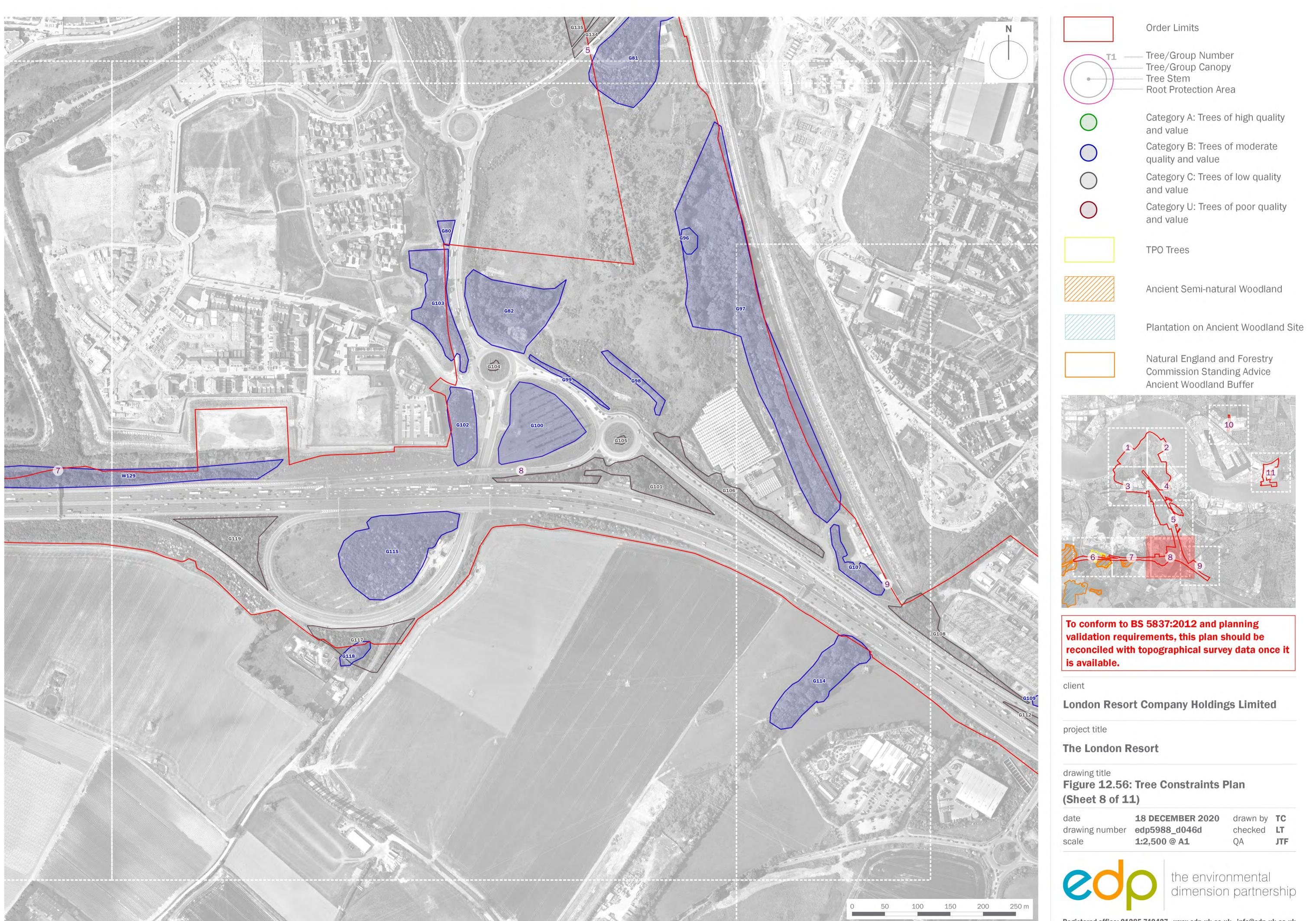


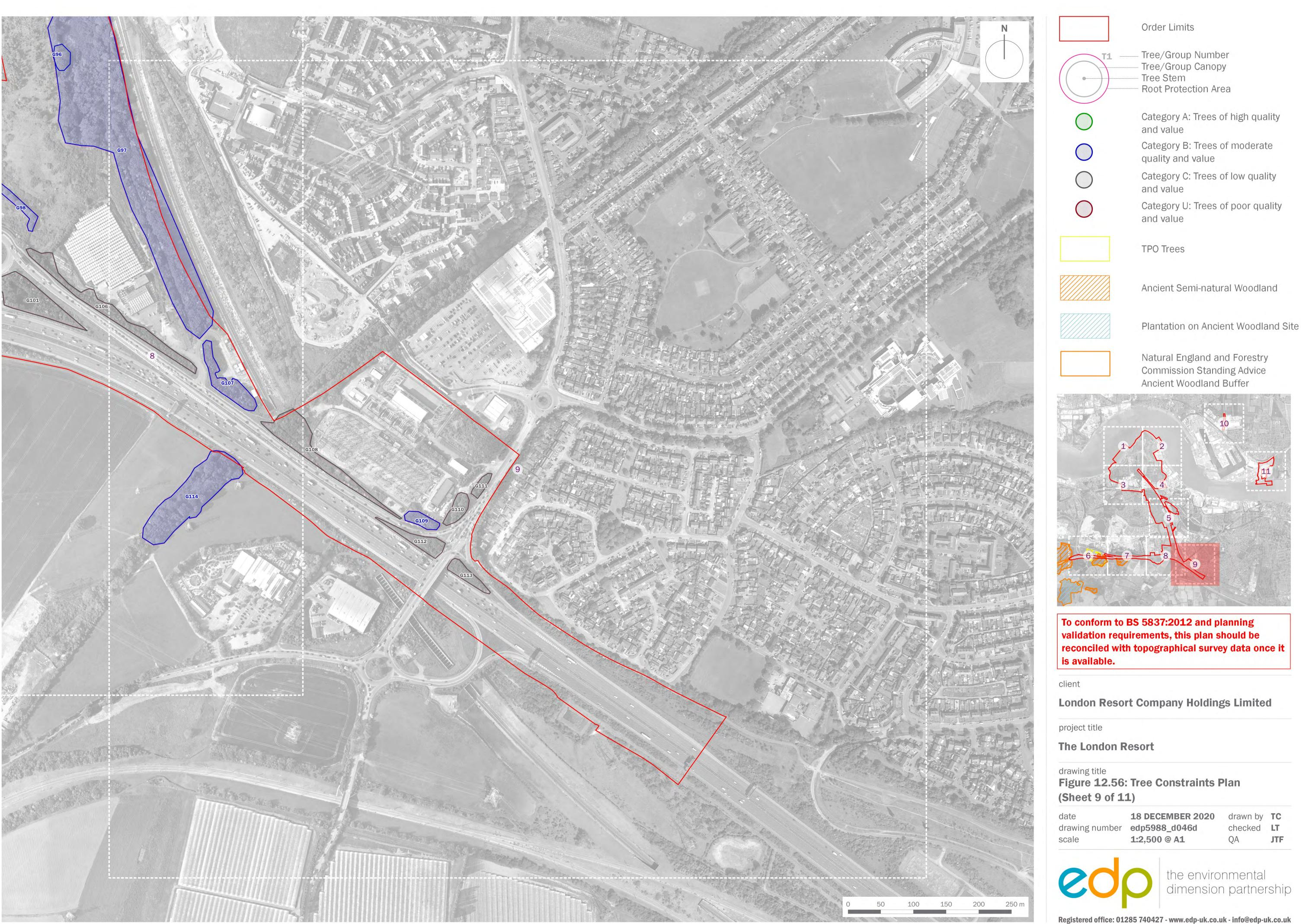
date	<b>18 DECEMBER 2020</b>	drawn by	тс	
drawing number	edp5988_d046d	checked	LT	
scale	<b>1:2,500 @ A1</b>	QA	JTF	



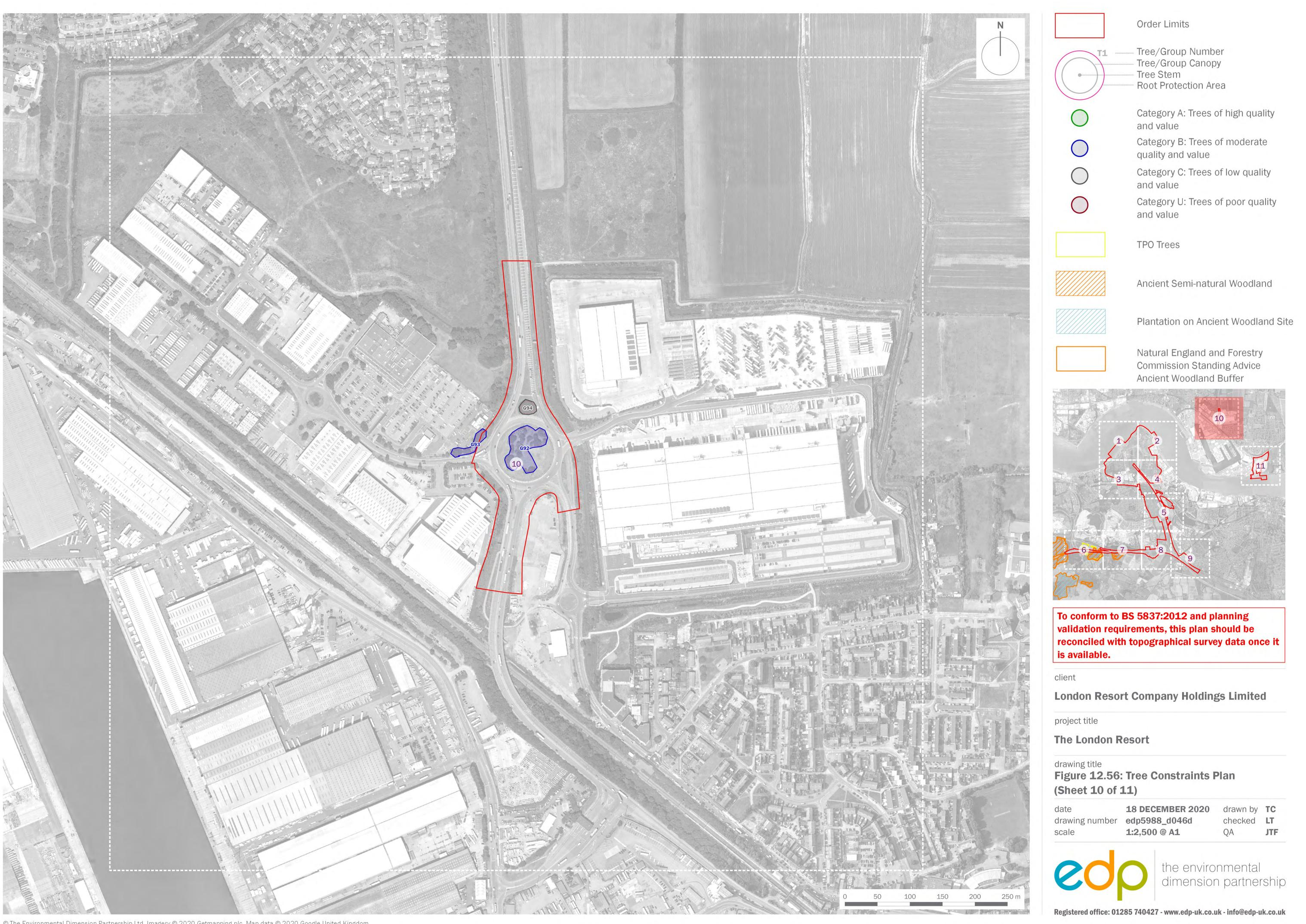
© The Environmental Dimension Partnership Ltd. Imagery © 2020 Getmapping plc, Map data © 2020 Google United Kingdom

date	<b>18 DECEMBER 2020</b>	drawn by	TC
drawing number	edp5988_d046d	checked	LT
scale	1:2,500 @ A1	QA	JTF





date	<b>18 DECEMBER 2020</b>	drawn by	тс
drawing number	edp5988_d046d	checked	LT
scale	<b>1:2,500 @ A1</b>	QA	JTF



© The Environmental Dimension Partnership Ltd. Imagery © 2020 Getmapping plc, Map data © 2020 Google United Kingdom

date	<b>18 DECEMBER 2020</b>	drawn by	тс
drawing number	edp5988_d046d	checked	LT
scale	<b>1:2,500 @ A1</b>	QA	JTF

